

PLANNING PROPOSAL PP0002/15

To facilitate a number of amendments (primarily minor policy and 'house-keeping' matters) to the Pittwater Local Environmental Plan 2014

February 2016

TABLE OF CONTENTS

PART 1:	OBJECTIVES OR INTENDED OUTCOMES	3
PART 2:	EXPLANATION OF PROVISIONS	4
PART 3:	JUSTIFICATION1	1
SECTION A	A NEED FOR THE PLANNING PROPOSAL1	.1
Section I	3 Relationship to Strategic Planning Framework1	.2
SECTION (C ENVIRONMENTAL, SOCIAL AND ECONOMIC IMPACT1	.3
Section I	D STATE AND COMMONWEALTH INTERESTS	.4
PART 4:	MAPPING1	5
PART 5:	COMMUNITY CONSULTATION1	6
PART 6:	PROJECT TIMELINE1	7
APPENDI	X 1: CONSIDERATION OF SEPPS1	8
APPENDI	X 2: CONSIDERATION OF SECTION 117 DIRECTIONS	:0
	X 3: CURRENT PITTWATER LEP 2014 MAPS2	3
	X 4: PROPOSED PITTWATER LEP 2014 MAPS3	6
APPENDI	X 5: CLAUSE 28 OF THE PITTWATER LEP 19936	3

PART 1: OBJECTIVES OR INTENDED OUTCOMES

The Pittwater Local Environmental Plan (LEP) 2014 came into effect on 27 June 2014. The LEP was intended as a translation of the provisions of the Pittwater LEP 1993 into the NSW Government's *Standard Instrument—Principal Local Environmental Plan* (Standard Instrument).

Following a thorough review of the Pittwater LEP 2014 after it was made, it was evident that a number of changes had been introduced in the period between Council adopting the draft Pittwater LEP on 20 December 2013 and the Pittwater LEP 2014 being made. The policy implications of these changes have been reviewed and it is considered necessary to rectify a number of the changes made.

Additionally, since the Pittwater LEP 2014 has been in effect, some 'house-keeping' matters have been identified and subsequent amendments are proposed to improve the accuracy and the effective operation of the plan.

The amendments proposed to the Pittwater LEP 2014 are generally consistent with the version of the draft Pittwater LEP adopted by Council on 20 December 2013, Council policies, the Pittwater LEP 1993 and/or provisions within the Pittwater 21 Development Control Plan (DCP) that were in place prior to the commencement of the Pittwater LEP 2014.

The objectives of this Planning Proposal are to amend the Pittwater LEP 2014 to:

- Rectify anomalies and discrepancies, and improve the clarity of the written instrument and maps.
- Implement or amend provisions consistent with the draft Pittwater LEP as publicly exhibited and/or adopted by Council, where certain provisions were altered or not included when the plan was made.
- Make other minor amendments relating to individual sites.

Council's General Manager (Council's sub-delegate) seeks to exercise the LEP making powers delegated under Section 59 of the *Environmental Planning & Assessment Act* (EP&A Act) in regard to this Planning Proposal. Council's General Manager thereby requests that a Written Authorisation to Exercise Delegation be issued.

PART 2: EXPLANATION OF PROVISIONS

The tables below provide a description and explanation of the proposed changes to the Pittwater LEP 2014.

Rectify anomalies and discrepancies, and improve the clarity of the written instrument and

	maps			
	Proposed Amendments	Description		
1	Amend clause 4.3 (Height of buildings) subclause (2F) to read: "Despite subclause (2), Development on land identified as "Area 6" on the Height of Buildings Map must not exceed a building height of 8.5 metres for a minimum distance of 12.5 metres, as measured from the front boundary of properties fronting Orchard Street, Macpherson Street, Warriewood Road or Garden Street."	The proposed amendment is intended to clarify where development must not exceed 8.5 metres in height in the Warriewood Valley Urban Release Area. The amendment will ensure that the 8.5 metre height requirement only applies to development fronting particular streets in the Warriewood Valley Urban Release Area – it does not apply to development that fronts any new street created within the existing "Area 6".		
2	Amend clause 4.3 (Height of buildings) by adding the following subclauses: 'Despite subclause (2), the height of a secondary dwelling or rural worker's dwelling must not exceed 5.5 metres if it is separate from the principal dwelling.' 'Despite subclause (2), the height of the second dwelling within a dual occupancy (detached) must not exceed 5.5 metres.'	The proposed amendment is intended to clarify that secondary dwellings, rural worker's dwellings and the second dwelling within a dual occupancy (detached) should be single storey in appearance, consistent with the Pittwater 21 DCP prior to the Pittwater LEP 2014 being made. SEPP (Affordable Rental Housing) 2009 under Schedule 1, Development standards for secondary dwellings, Part 3, clause 6 stipulates a maximum building height of 8.5 metres for a secondary dwelling. However SEPP (Affordable Rental Housing) 2009 does not apply to Zone E4 Environmental Living, which covers a large portion of Pittwater's residential areas and Zone RU2 Rural landscape in which rural workers dwelling is permitted. The Amendment seeks to clarify that secondary dwelling and rural workers dwellings in zones E4 and RU2 respectively must not exceed a height of 5.5 metres. The intention of the provision is to ensure these types of structures are single storey and remain consistent with the existing character of the surrounding locality.		
		It is noted that these subclauses were included in the draft Pittwater LEP as adopted by Council on 20 December 2013, however they were not included in the Pittwater LEP 2014 when it was made.		

3	Amend the Height of Buildings Map Grid Map 012 in relation to 14 Orchard Street, Warriewood (Sector 901F), as per Attachment 4.13.	The proposed amendment is intended to rectify an error on the Height of Buildings Map in relation to Sector 901F of the Warriewood Valley Urban Release Area.
		The amendment will ensure that the height conveyed on the Height of Buildings Map is consistent with the boundary of the Warriewood Valley Urban Release Area and the Land Zoning Map. It will ensure that on 14 Orchard Street, Warriewood (Sector 901F) a 10.5 metre height limit only applies to the area within the Warriewood Valley Urban Release Area and that an 8.5 metre height limit applies to the area outside the Warriewood Valley Urban Release Area.
		14 Orchard Street Warriewood Valley was considered under the Warriewood Valley Strategic Review Report 2012 (2012 Strategic Review) which was prepared by Pittwater Council in collaboration with the Department of Planning and Infrastructure.
		The 2012 Strategic Review recommended a density of 10 dwellings per developable hectare for 14 Orchard Street, which equates to a maximum dwelling yield of 14 dwellings which is reflected in clause 6.1(3) of Pittwater Local Environmental Plan 2014.
		Adjoining Sectors 901D and 901E (also known as 1 Fern Creek Road and part 12 Orchard Street) have the same density of 10 dwellings per developable hectare and have an 8.5 metre maximum building height as reflected on the Height of Buildings Map Sheet HOB_012.
		At the density of 10 dwellings per developable hectare, it is anticipated that the residential form would be of a lower scale and not requiring a building height above 8.5 metres which is the standard generally applied to the broader Pittwater LGA.
		The maximum 10.5 metre building height requirement was to apply to those sectors along Macpherson Street, Garden Street and Orchard Street that have been allocated a density of 32 dwellings per developable hectare subject to the building height along the immediate street frontages being limited to 8.5 metres.
		This was the intent of the recommendations of the 2012 Strategic Review as agreed to by

		then Director-General of Planning and
		adopted by Pittwater Council.
4	Amend clause 6.1(1)(c) to remove:	The proposed amendment is intended to remove an objective that is no longer relevant.
	'to facilitate the mitigation of odours from	
	the Warriewood Sewage Treatment Plant	The subclause that related to this objective
	on the users and occupiers of residential	(i.e. the subclause that translated clause 30D
	development in a buffer area.'	of the Pittwater LEP 1993) was removed prior to the Pittwater LEP 2014 being made. Accordingly, the objective is no longer
		relevant.
5	Amend Schedule 1 subclause 19 to read as	The proposed amendment is intended to
	follows:	rectify an error in the Pittwater LEP 2014 that
		relates to the boundary of an area associated
	19 Use of certain land at 1191 Barrenjoey	with an additional permitted use that is
	Road, Palm Beach	currently in operation and was permitted under the Pittwater LEP 1993.
	(1) This clause applies to land:	
	(a) at 1191 and 1193 Barrenjoey Road,	The amendment will ensure that the use of the
	Palm Beach, being Lot 298, DP 721572	site will continue to be permissible.
	and Lot 7005, DP 1117451, and	
	(b) identified as "Area 19" on the	
	Additional Permitted Uses Map.	
	Amend the Additional Permitted Uses Map Grid Map 014 to accurately identify the extent of "Area 19" consistent with area	
	currently leased for these purposes. "Area	
	19" should be amended as per Attachment	
	4.3.	
6	Amend the Land Zoning Map Grid Map 007	The proposed amendment is intended to
	so the portion of 167 Mona Vale Road,	rectify an anomaly. A portion of privately
	Ingleside currently zoned SP2 Infrastructure	owned land at 167 Mona Vale Road, Ingleside
	"Classified Road" is instead zoned RU2	is currently zoned SP2 Infrastructure
	Rural Landscape consistent with the	"Classified Road", but is not identified on the
	remainder of the allotment, as per Attachment 4.26 .	Land Reservation Acquisition Map.
		The Roads & Maritime Services (RMS) has
	Amend the Lot Size Map Grid Map 007 so a	confirmed that they do not intend to acquire
1	minimum subdivision lot size of 20,000	the portion of 167 Mona Vale Road, Ingleside
	allotment, as per Attachment 4.24 .	
		remaining area of the allotment.
		The Lot Size Mon autoesquently requires
1		
		applies to the whole allotment.
	minimum subdivision lot size of 20,000 square metres applies to the whole allotment, as per Attachment 4.24 .	that is zoned SP2 Infrastructure "Classified Road". As such, the SP2 zone is not appropriate and should instead be zoned RU Rural Landscape, consistent with the remaining area of the allotment. The Lot Size Map subsequently requires amendment to ensure the minimum subdivision lot size of 20,000 square metres

7	Amend the Height of Buildings Map Grid Maps 013 and 017 as per Attachments 4.14 and 4.15 (Elanora Heights) and 4.19 and 4.20 (Newport).	The proposed amendment is intended to provide improved readability of the Height of Buildings Map and consistency with approved masterplans in relation to the Elanora and Newport commercial centres.
		Since the Pittwater LEP 2014 was made, issues have arisen with determining the height standard on the Height of Buildings Map in certain centres. To improve the readability, it is proposed to include inset maps at a larger scale for the Elanora and Newport commercial centres. This amendment also ensures that the inset maps are as accurate as possible in locating the boundary between different height controls, consistent with the approved masterplans.

Implement or amend provisions consistent with the draft Pittwater LEP as publicly exhibited and/or adopted by Council, where certain provisions were altered or not included when the plan was made

	Proposed Amendments	Description
8	Amend Clause 7.8 (Limited development on foreshore area) subclause (2) to remove reference to 'extension' and 'alteration', as follows:	The proposed amendment is intended to remove the ability to undertake extensions and alterations to buildings in the foreshore area.
	(2) Development consent must not be granted for development on land in the foreshore area except for the following purposes:	The proposed amendment is generally consistent with the intention of the draft Pittwater LEP that was publicly exhibited and adopted by Council on 20 December 2013.
	(a) the extension or rebuilding of an existing dwelling wholly or partly on the foreshore area if the footprint of the extension or alteration will not extend any further forward of the foreshore	The proposed amendment is necessary as the Pittwater LEP 2014 was intended to be a 'like for like' translation of the Pittwater LEP 1993 and Pittwater 21 DCP, which did not permit the erection of a building in the foreshore area.
	building line than the footprint of the existing dwelling,	Prior to the commencement of the Pittwater LEP 2014, our foreshore building line control was located in the Pittwater 21 DCP and read (inter alia):
		"Development is prohibited between the foreshore building line and property boundary adjacent to the waterway, except development for the purpose of the following: i. boating facilities; ii. an inground swimming pool at natural ground level; iii. fencing; iv. works to enable pedestrian access; and v. seawalls"
		This policy did not allow extensions of dwellings below the foreshore building line and

		as such we wish to continue with a consistent policy in this regard. In modifying Council's version of the local provision, the Pittwater LEP 2014 that was made has increased the development potential in the foreshore area beyond the previously well-established limits that Council had in place. As such, it is necessary for clause 7.8 to be amended to remove the ability for buildings to be extended and altered in any way that increases the footprint or extent of a building within the foreshore area. Arbitrarily applying the standard wording of the model provision represents a fundamental change to the long standing policy applying to development below the foreshore building line in Pittwater, a change which was not agreed to by the Council or the community.
9	 Amend Schedule 1 by adding the following subclause: 24. Use of certain land in Zone SP2 Infrastructure "Classified Road" (1) This clause applies to land identified as "Area 24" on the Additional Permitted Uses Map. (2) Development for purposes ancillary to a dwelling house (eg. driveways, paths, carports, garages, inclinators and the like) are permitted with development consent, but only if the consent authority has considered the following: The effect of the proposed development on the costs of acquisition The imminence of acquisition, and The costs associated with the reinstatement of the land for the purposes for which it is to be acquired. Amend the Additional Permitted Uses Map to include "Area 24", as per Attachments 4.1-4.6. 	The proposed amendment would permit 'access structures ancillary to a dwelling house' on privately-owned land zoned SP2 Infrastructure "Classified Road". Under the Pittwater LEP 2014 (clause 5.1A), such structures would not be permitted over land zoned SP2 Infrastructure "Classified Road". The draft Pittwater LEP originally incorporated 'structures associated with vehicular and pedestrian access including garages, carports, stairs, paths, inclinators and the like' as a type of development permitted on such land through clause 5.1A (Development on land intended to be acquired for public purposes). It is understood that Parliamentary Counsel did not support this approach. Clause 28 of the Pittwater LEP 1993 provided the flexibility for land uses for any purpose to be permitted on land intended to be acquired (see clause 28 at Appendix 5). Accordingly, numerous properties had the opportunity to undertake a number of land uses, including building a dwelling house. The Pittwater LEP 2014 does not provide for such flexibility through the ability to exercise discretion for the purpose of any development on land intended to be acquired. This has reduced the development potential for properties that are undeveloped, as they will not be able to comply with clause 7.10 if there

is no suitable access. It would be Council's preference for a clause that is similar to clause 28 of the Pittwater LEP 1993 to be included in the Pittwater LEP 2014. However, as such a request has previously
been raised though to no avail, it is now proposed to provide for 'access structures associated with a dwelling house' on privately- owned land zoned SP2 Infrastructure "Classified Road" via Schedule 1.
It is not considered that such works can be undertaken as ancillary or incidental to a dwelling house if a dwelling house is prohibited in the SP2 zone.
This issue is exacerbated by the fact that acquisition is unlikely in some areas such as Barrenjoey Road, Bilgola.
It has been suggested that the properties could rely on existing use rights, however reliance on existing use rights, and undertaking ancillary or incidental work to a development that relies on existing use rights, is considered to make the approval process more complex, onerous and lengthy. Additionally, existing use rights would not apply where a dwelling house is yet to be constructed. As such, it is not our preference for properties to rely on existing use rights in order to gain reasonable access.
Relying on exempt and complying development would also fail to address the issue, as development for the purposes of driveways, hardstand areas, carports and garages, in many cases, fail to meet the necessary criteria of the Codes SEPP due to topography. For example, creating a safe driveway and parking area, whether enclosed or not, may require excavation greater than 1 metre and may also be located forward of the building line.
Further, is noted that if this proposed amendment is not supported, maintaining the current planning regime for these properties would be maintaining an inconsistency with Section 117 Direction 3.1 (Residential zones), in particular 5(b).

Make other minor am	endments relating to	individual sites
	channelle relating to	

Proposed AmendmentsDescription10Amend the Land Zoning Map Grid Area 012 for 6A Macpherson Street, Warriewood (Lot 6 DP 1161389) from R3 Medium Density Residential to RE1 Public Recreation, as per Attachment 4.27.6A Macpherson Street, Warriewood mapped as creekline corridor on the Pitt LEP 2014 Urban Release Area Map and Warriewood Valley Section 94 Contrit Plan adopted by Council.As land mapped as creekline corridor of into Council ownership, council intend rezone the land to RE1 Public Recre consistent with the areas of creekline corridor of already in Council ownership.The proposed amendment is required as land has been dedicated to Council and for	water in the oution omes ds to eation
for 6A Macpherson Street, Warriewood (Lot 6 DP 1161389) from R3 Medium Density Residential to RE1 Public Recreation, as per Attachment 4.27.mapped as creekline corridor on the Pitt LEP 2014 Urban Release Area Map and Warriewood Valley Section 94 Contrib Plan adopted by Council.As land mapped as creekline corridor or into Council ownership, council intend rezone the land to RE1 Public Recre consistent with the areas of creekline corridor or already in Council ownership.	water in the oution omes ds to eation
into Council ownership, council intend rezone the land to RE1 Public Recre consistent with the areas of creekline co already in Council ownership. The proposed amendment is required as	ds to eation
land has been dedicated to Council and for part of the creek line corridor shown on the Urban Release Area Map.	orms
11Remove 67A Marine Parade, Avalon Beach (Lot 2 DP 1205310) from the Land Reservation Acquisition Map, as per Attachment 4.23.The proposed amendment is required as land has been acquired.	the
 12 Amend Lot Size Map Sheet LSZ_012 by: Changing the minimum Lot Size of part of 14 Walana Cresent, Mona Vale (Lot 367 DP806738) from 20,000 sq m (2.0ha) to 700 sq m, Change the minimum Lot Size of part of 2 Fern Creek Road, Warriewood (Lot 2 DP 736961) from 10,000 sq m (1.1ha) to 2,000 sq m. Change the minimum Lot Size of 8 Jubilee Ave, Warriewood (Lot 1 DP5055) from 10,000sq m (1.1ha) to 8,000 sq m As per Attachment 4.25 	n be ed spite eting
As per Attachment 4.25	

PART 3: JUSTIFICATION

Section A Need for the Planning Proposal

1. Is the Planning Proposal a result of any strategic study or report?

The Planning Proposal stems from the preparation of the Pittwater LEP 2014 in line with the Standard Instrument.

On 5 November 2007, Council resolved to commence the statutory process to prepare a new LEP for Pittwater in line with the Standard Instrument.

In August 2011, Council adopted the *Pittwater Local Planning Strategy*, which was prepared to establish an equitable, consistent and transparent policy framework for local level planning to guide land use planning and decision-making into the future.

The *Pittwater Local Planning Strategy* identified that Pittwater is on track to achieve set housing and employment targets (as identified in the relevant Metropolitan Strategy for Sydney at the time – *A City of Cities – A Plan for Sydney's Future* and the draft North East Subregional Strategy) without the need to increase housing or employment capacity in the Local Government Area (LGA). The *Pittwater Local Planning Strategy* provided the basis for preparing the Pittwater LEP 2014.

Having established that the planning regime in Pittwater was adequate to meet housing and employment targets, Council resolved to undertake a 'like for like' approach to preparing the new LEP for Pittwater, or a translation of the previous LEP – the Pittwater LEP 1993.

Council adopted the draft Pittwater LEP on 20 December 2013.

Following a thorough review of the Pittwater LEP 2014 after it was made, it was evident that a number of changes had been introduced in the period between Council adopting the draft Pittwater LEP and the Pittwater LEP 2014 being made.

Meetings were held with the Hon. Robert Stokes MP (then Minister for the Environment, Minister for Heritage, Minister for the Central Coast, and Assistant Minister for Planning) and DP&E staff to discuss issues with some of the changes made to the Pittwater LEP 2014 and to establish a forward path for each.

In line with the intention to undertake a 'like for like' approach to preparing the new LEP for Pittwater, and following the meetings held with the Hon. Robert Stokes MP and DP&E staff, a number of changes made to the Pittwater LEP 2014 are sought to be rectified.

Further, since the Pittwater LEP 2014 has been in effect, some 'house-keeping' matters have been identified and subsequent amendments are proposed to improve the accuracy and the effective operation of the plan.

2. Is the Planning Proposal the best means of achieving the objectives or intended outcomes, or is there a better way?

Yes. The Planning Proposal is the best and only means of achieving the objectives.

Section B Relationship to Strategic Planning Framework

3. Is the Planning Proposal consistent with the objectives and actions contained within the applicable regional or sub-regional strategy (including the Sydney Metropolitan Strategy and exhibited draft strategies)?

The Planning Proposal is considered to be consistent with the objectives and actions contained in *A Plan for Growing Sydney* and the Draft North East Subregion Strategy. The proposed amendments will not have a significant impact on such objectives and actions. In particular, it is unlikely that any of the proposed amendments will affect the delivery of housing or employment in the Pittwater LGA. However, it is noted that if proposed amendment no. 13 (in Part 2 of this Planning Proposal) is not supported, this will restrict certain properties from being able to construct a dwelling house, thereby reducing the development potential of the land from that which was permissible under the Pittwater LEP 1993.

4. Is the Planning Proposal consistent with the council's local strategy or other local strategic plan?

The Planning Proposal is considered to be consistent with the Pittwater Local Planning Strategy.

The *Pittwater Local Planning Strategy* provides an evidence-based rationale and policy framework to guide land use planning and decision making in Pittwater.

Pittwater 2025 is Council's Community Strategic Plan – a 12 year community plan outlining the community's aspirations and desires to shape Pittwater's future. The amendments proposed are of a minor nature and will not have a significant impact on the strategies outlined in *Pittwater 2025*. Though several of the amendments proposed in this Planning Proposal are considered necessary to achieve the community's aspirations in relation to land use and development, including proposed amendments no. 11 and 12 (in Part 2 of this Planning Proposal).

5. Is the Planning Proposal consistent with applicable State Environmental Planning Policies?

This Planning Proposal is considered to be consistent with the relevant State Environmental Planning Policies (see **Appendix 1**).

6. Is the Planning Proposal consistent with applicable Ministerial Directions (Section 117 Directions)?

The Planning Proposal is considered to be consistent with the applicable Ministerial Directions (see **Appendix 2**).

Section C Environmental, social and economic impact

7. Is there any likelihood that critical habitat or threatened species, populations or ecological communities, or their habitats, will be adversely affected as a result of the proposal?

No. It is unlikely that critical habitat or threatened species, populations or ecological communities, or their habitats will be adversely affected as a result of the proposed amendments in this Planning Proposal. However, it is noted that if amendment no. 12 (in Part 2 of this Planning Proposal) is not supported, the natural environment within the foreshore area is likely to be affected, which may or may not include impact on critical habitat or threatened species, populations or ecological communities, or their habitats.

8. Are there any other likely environmental effects as a result of the Planning Proposal and how are they proposed to be managed?

No. It is unlikely that other environmental effects will result from the proposed amendments in this Planning Proposal. However, it is noted that if amendment no. 12 (in Part 2 of this Planning Proposal) is not supported, the natural environment within the foreshore area is likely to be affected.

9. How has the Planning Proposal adequately addressed any social and economic effects?

As Council resolved to undertake a 'like for like' approach to preparing the new LEP for Pittwater, or a translation of the previous LEP – the Pittwater LEP 1993, all care was taken within the bounds of the Standard Instrument, to ensure that the new LEP for Pittwater provides for development outcomes (including social and economic outcomes) generally consistent with the previous Pittwater LEP 1993 where appropriate.

As the proposed amendments in this Planning Proposal are intended to rectify changes made to the Pittwater LEP 2014 since Council adopted the draft Pittwater LEP on 20 December 2013, or to address 'house-keeping' matters that have been identified since the LEP came into effect; the proposed amendments are considered to be of a minor nature and seek to maintain the intended 'like for like' approach undertaken to prepare the Pittwater LEP 2014 and, subsequently, the outcomes (including social and economic) of the Pittwater LEP 1993.

Section D State and Commonwealth interests

10. Is there adequate public infrastructure for the Planning Proposal?

No additional public infrastructure is required as a result of the proposed amendments in this Planning Proposal.

11. What are the views of state and Commonwealth public authorities consulted in accordance with the Gateway Determination?

No formal consultation has been undertaken, therefore the views of state and Commonwealth public authorities have not yet been sought.

Consultation with all required public authorities will be undertaken in accordance with the Gateway Determination.

PART 4: MAPPING

The proposed amended Pittwater LEP 2014 Maps are contained in **Appendix 4**.

PART 5: COMMUNITY CONSULTATION

Community consultation will be undertaken in accordance with Section 57 of the EP&A Act and the requirements of '*A guide to preparing local environmental plans*' (Department of Planning & Infrastructure, 2013).

As part of the statutory public exhibition of the Planning Proposal, the following is proposed to be undertaken:

- A 28-day public exhibition period
- Notification in writing to landowners directly affected by site specific amendments, registered Pittwater community groups and Chambers of Commerce, and relevant public authorities and State agencies at the commencement of the public exhibition period
- Notification in the Manly Daily at the commencement of the public exhibition period
- Relevant documentation available at Council's Customer Service Centres and libraries for the duration of the public exhibition period
- Relevant documentation on Council's website for the duration of the public exhibition period
- Council staff will be available to respond to any enquiries

PART 6: PROJECT TIMELINE

Planning Proposal Milestone	Timeframe	Anticipated Completion Date
Council decision to forward Planning Proposal to Gateway	-	17 February 2016
Date of Gateway determination	6 weeks from Council decision to forward Planning Proposal to Gateway	30 May 2016
Completion of required technical information	Due to the nature of this Planning Proposal it is not anticipated that additional technical information will be required	-
Government agency consultation	Formal consultation will be undertaken concurrent to the public exhibition	-
Public exhibition	28 days,	4 June to 13 July 2016
Consideration of submissions	2 weeks following the public exhibition	27 July 2016
Consideration of Planning Proposal post-exhibition and report to Council	4 weeks following the public exhibition	10 August 2016
Council decision to finalise LEP	Next available council meeting following post-exhibition consideration	15 August 2016
Submission to DP&E and PCO to prepare draft instrument	Following Council decision to finalise LEP	17 August 2016
RPA to make plan (if delegated)	2 weeks from receipt of final draft instrument and maps from PCO and DP&E	September / October 2016
Notification of LEP/LEP comes into force	1 week from RPA making the plan	September / October 2016

Appendix 1: Consideration of SEPPS

The following SEPP's are relevant to the Pittwater LGA. The table below identifies which of the relevant SEPPs apply to the Planning Proposal (or not) and, if applicable, whether the Planning Proposal is consistent with the provisions of the SEPP.

Title of State Environmental Planning Policy (SEPP)	Applicable	Consistent	Reason for inconsistency
SEPP No 1 – Development Standards	NO	-	-
SEPP No 14 – Coastal Wetlands	NO	-	-
SEPP No 21 – Caravan Parks	NO	-	-
SEPP No 26 – Littoral Rainforests	NO	-	-
SEPP No 30 – Intensive Agriculture	NO	-	-
SEPP No 32 – Urban Consolidation (Redevelopment of Urban Land)	NO	-	-
SEPP No 33 – Hazardous and Offensive Development	NO	-	-
SEPP No 44 – Koala Habitat Protection	NO	-	-
SEPP No 50 – Canal Estate Development	NO	-	-
SEPP No 55 – Remediation of Land	NO	-	-
SEPP No 62 – Sustainable Aquaculture	NO	-	-
SEPP No 64 – Advertising and Signage	NO	-	-
SEPP No 65 – Design Quality of Residential Flat Development	NO	-	-
SEPP No 70 – Affordable Housing (Revised Schemes)	NO	-	-
SEPP 71 – Coastal Protection	YES	YES	-
SEPP (Affordable Rental Housing) 2009	NO	-	-
SEPP (Building Sustainability Index: BASIX) 2004	NO	-	-
SEPP (Exempt and Complying Development Codes) 2008	NO	-	-
SEPP (Housing for Seniors or People with a Disability) 2004	NO	-	-

SEPP (Infrastructure) 2007	NO	-	-
SEPP (Major Development) 2005	NO	-	-
SEPP (Mining, Petroleum Production and Extractive Industries) 2007	NO	-	-
SEPP (Miscellaneous Consent Provisions) 2007	NO	-	-
SEPP (State and Regional Development) 2011	NO	-	-

If there are any inconsistencies with any applicable SEPP, it is noted that the SEPP will prevail to the extent of the inconsistency.

Further, it is noted that if the amendment proposed to Clause 7.8 of the Pittwater LEP 2014 is not supported, maintaining it as is would be inconsistent with the Aims and Part 2 (Matters for consideration) of SEPP 71 – Coastal Protection (in the area that makes up the coastal zone).

The following is a list of the deemed SEPP's (formerly Sydney Regional Environmental Plans) relevant to the Pittwater LGA. The table below identifies which of the relevant deemed SEPP's apply to the Planning Proposal (or not) and, if applicable, whether the Planning Proposal is consistent with the provisions of the deemed SEPP's.

Title of deemed SEPP, being Sydney Regional Environmental Plan (SREP)	Applicable	Consistent	Reason for inconsistency
SREP No 20 – Hawkesbury-Nepean River (No 2 -1997)	NO	-	-

Appendix 2: Consideration of Section 117 Directions

1 Employment and Resources

	Direction	Applicable	Consistent
1.1	Business and Industrial Zones	YES	YES
1.2	Rural Zones	YES	YES
1.3	Mining, Petroleum Production and Extractive	NO	-
	Industries		
1.4	Oyster Aquaculture	NO	-
1.5	Rural Lands	NO	-

Justification for inconsistency

Nil.

2 Environment and Heritage

	Direction	Applicable	Consistent
2.1	Environmental Protection Zones	YES	YES
2.2	Coastal Protection	YES	YES
2.3	Heritage Conservation	YES	YES
2.4	Recreation Vehicle Areas	YES	YES

Justification for inconsistency

The Planning Proposal does not include provisions that meet the requirements of:

- 2.1(4)
- 2.2(4)

However, it does not include provisions that are inconsistent with such requirements.

3 Housing, Infrastructure and Urban Development

	Direction	Applicable	Consistent
3.1	Residential Zones	YES	YES
3.2	Caravan Parks and Manufactured Home Estates	YES	YES
3.3	Home Occupations	YES	YES
3.4	Integrating Land Use and Transport	YES	YES
3.5	Development Near Licensed Aerodromes	NO	-
3.6	Shooting Ranges	NO	-

Justification for inconsistency

The Planning Proposal does not include provisions that meet the requirements of:

- 3.1(4) or (5)
- 3.2(4) or (5)
- 3.3(4)
- 3.4(4)

However, it does not include provisions that are inconsistent with such requirements.

Further, is noted that if the proposed amendment to Schedule 1 (in relation to the use of certain land in Zone SP2 Infrastructure "Classified Road") is not supported, maintaining the current planning regime for these properties would be maintaining an inconsistency with Section 117 Direction 3.1 (Residential zones), in particular 5(b).

4 Hazard and Risk

	Direction	Applicable	Consistent
4.1	Acid Sulphate Soils	YES	YES
4.2	Mine Subsidence and Unstable Land	NO	-
4.3	Flood Prone Land	YES	YES
4.4	Planning For Bushfire Protection	YES	YES

Justification for inconsistency

The Planning Proposal does not include provisions that meet the requirements of:

- 4.1(4), (5), (6), or (7)
- 4.3(4), (5), (6), (7), or (8)
- 4.4(4), (5) or (6)

However, it does not include provisions that are inconsistent with such requirements.

5 Regional Planning

	Direction	Applicable	Consistent
5.1	Implementation of Regional Strategies	NO	-
5.2	Sydney Drinking Water Catchments	NO	-
5.3	Farmland of State and Regional Significance on	NO	-
	NSW Far North Coast		
5.4	Commercial and Retail Development along the	NO	-
	Pacific Hwy, North Coast		
5.8	Second Sydney Airport: Badgerys Creek	NO	-

Justification for inconsistency

N/A

6 Local Plan Making

	Direction	Applicable	Consistent
6.1	Approval and Referral Requirements	YES	YES
6.2	Reserving Land for Public Purposes	YES	YES
6.3	Site Specific Purposes	YES	YES

Justification for inconsistency

Nil.

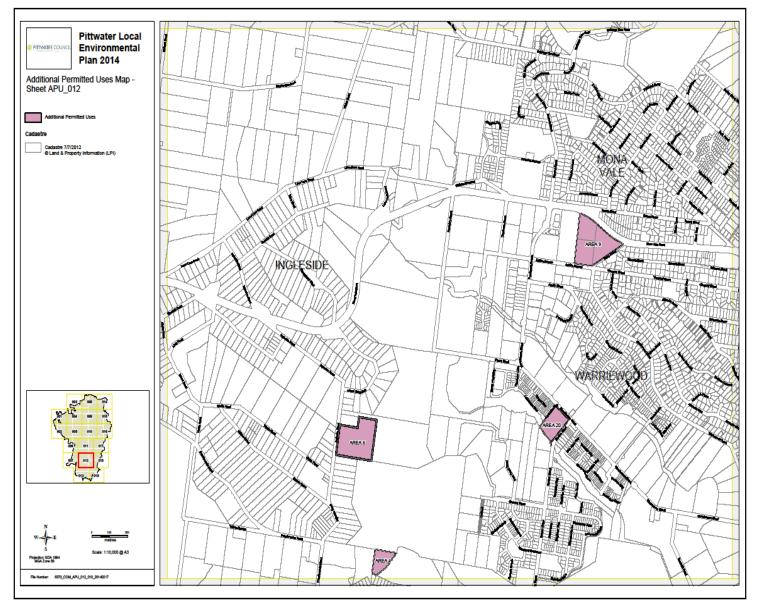
7 Metropolitan Planning

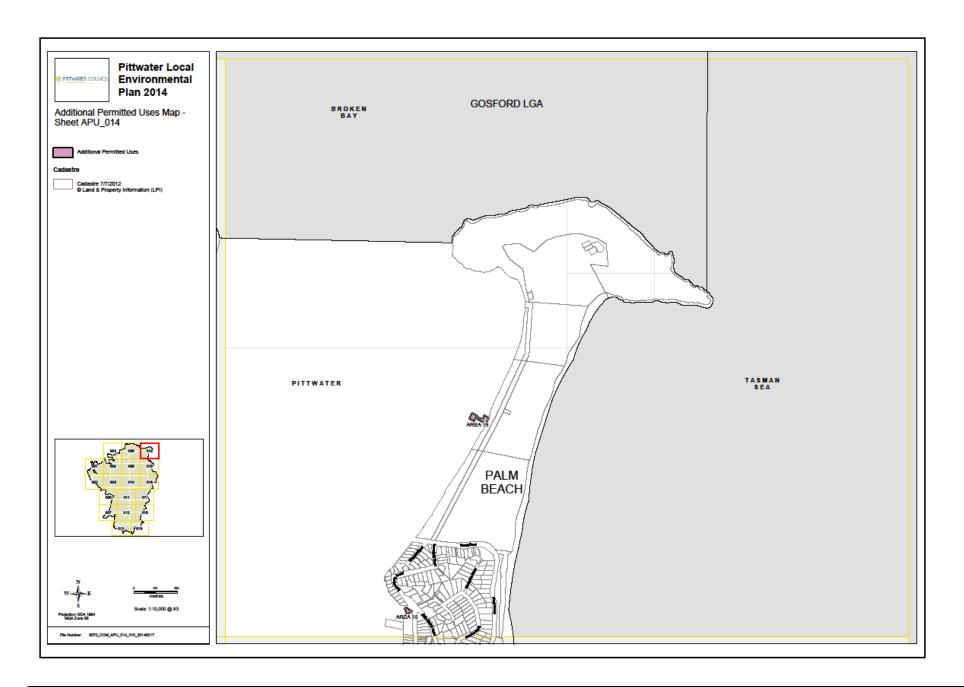
	Direction	Applicable	Consistent
7.1	Implementation of the Metropolitan Strategy	YES	YES

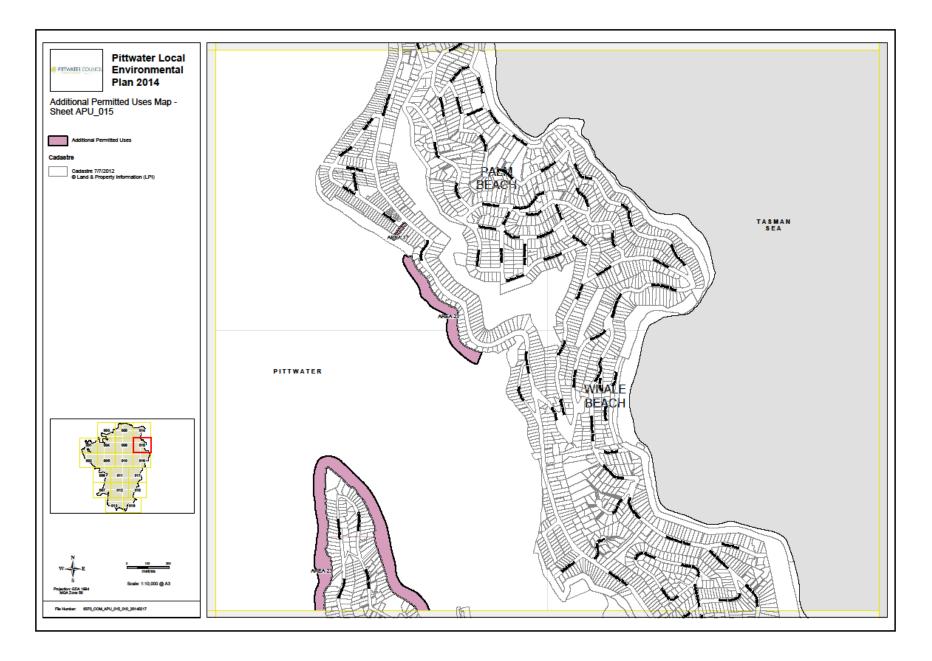
Justification for inconsistency

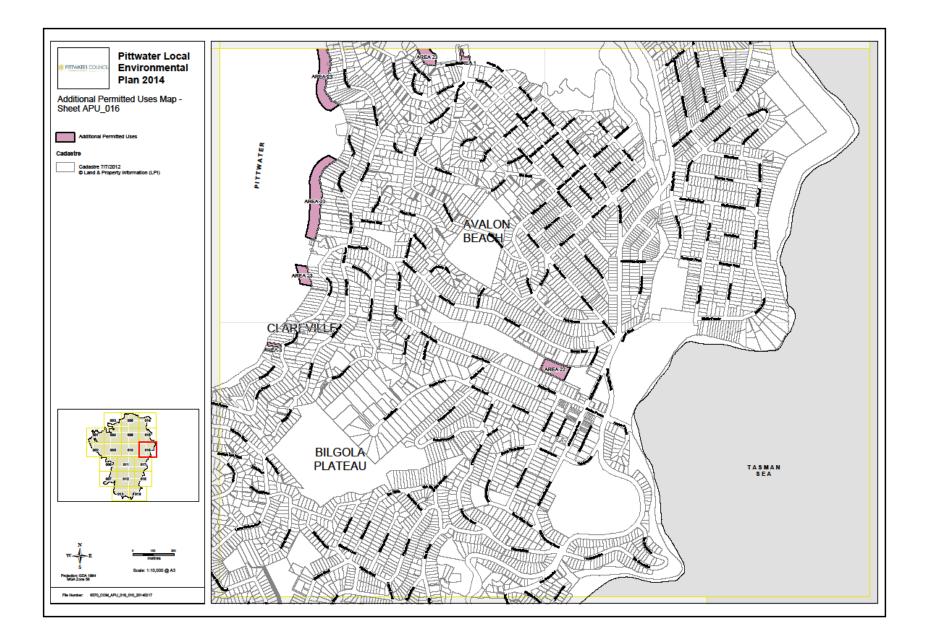
Nil.

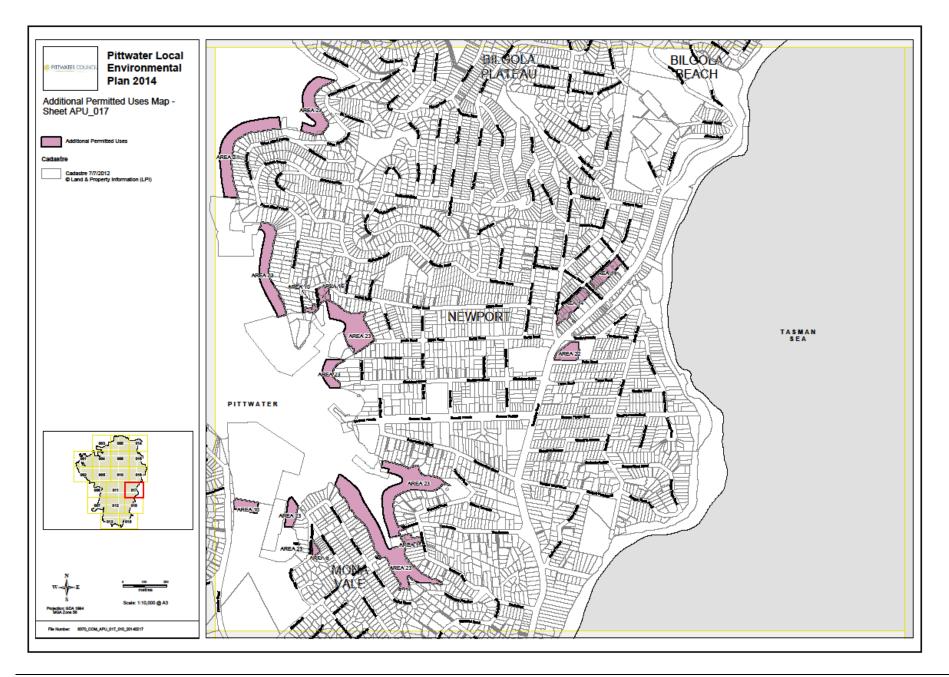


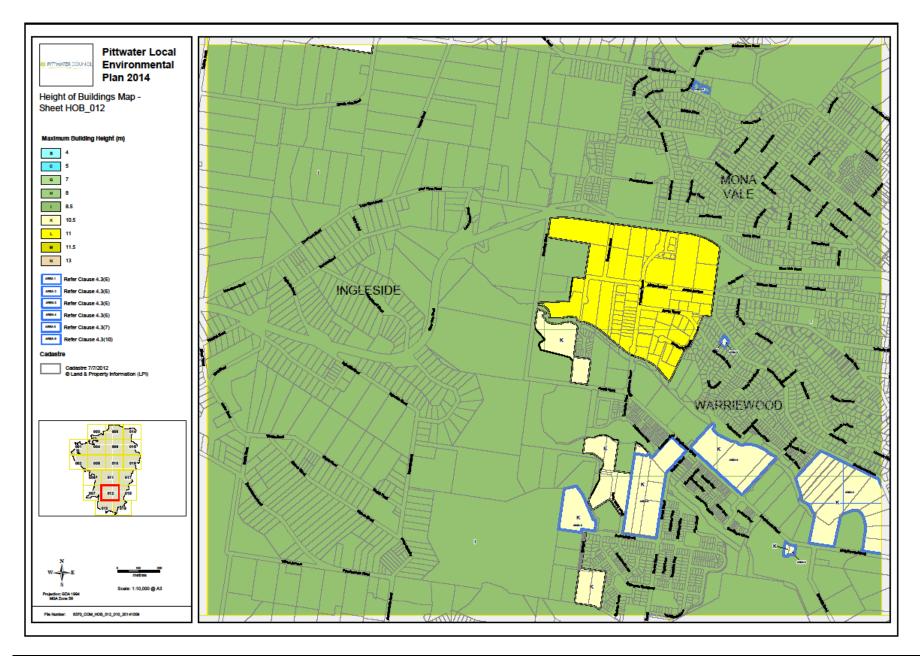


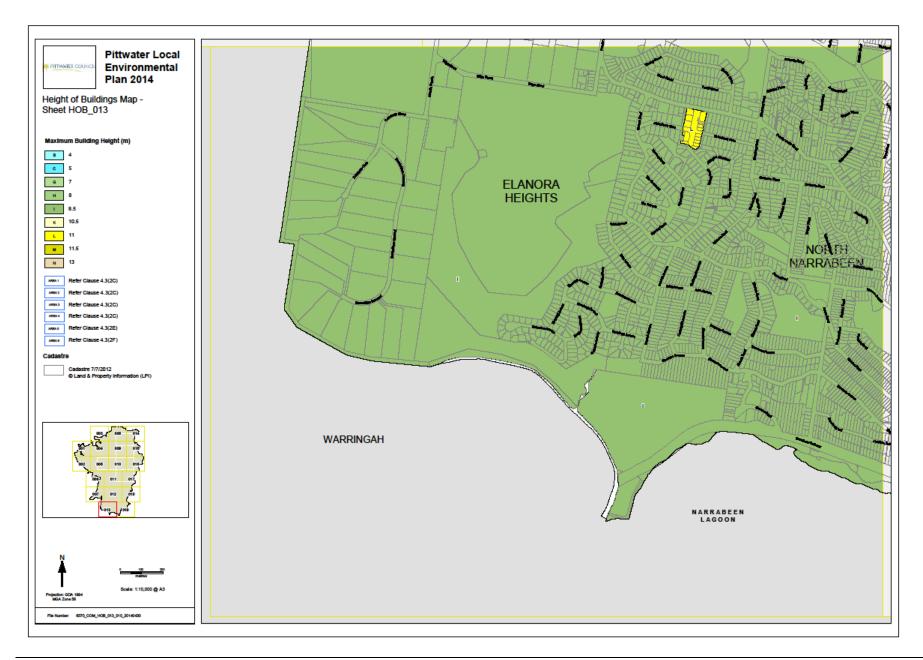


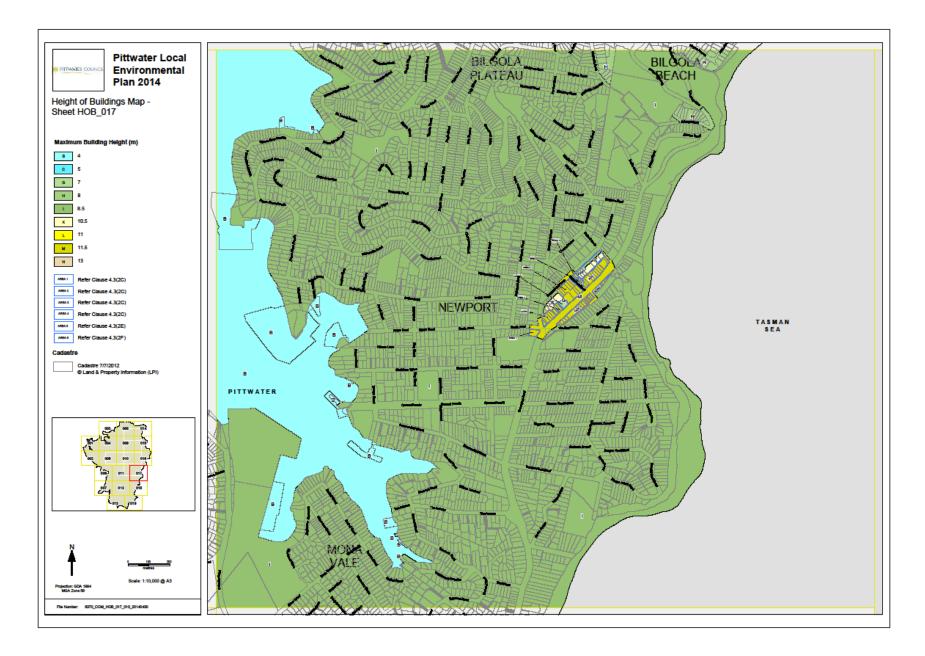


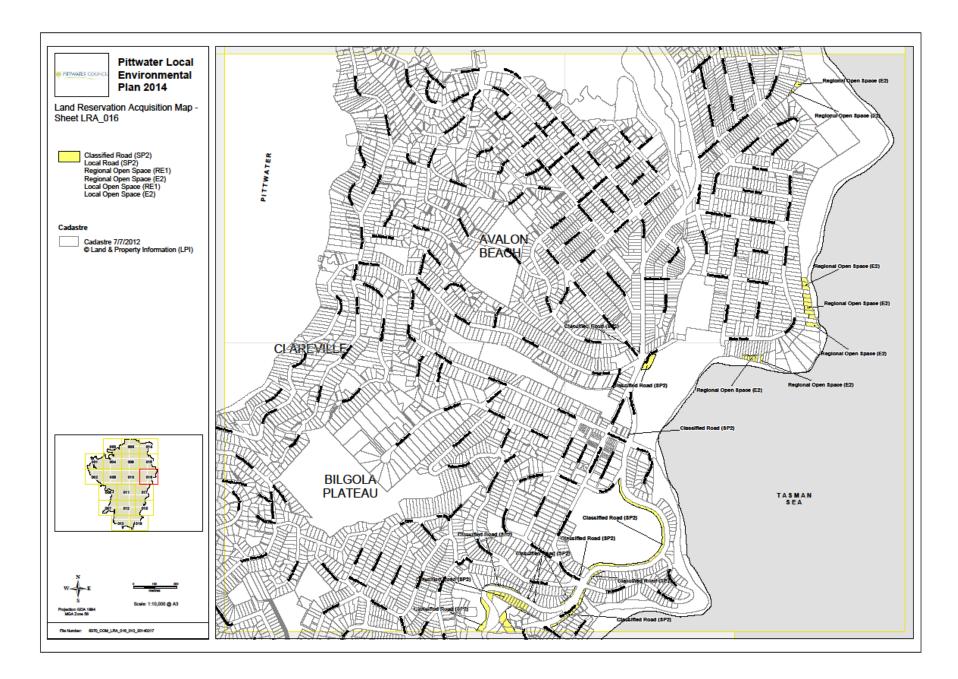


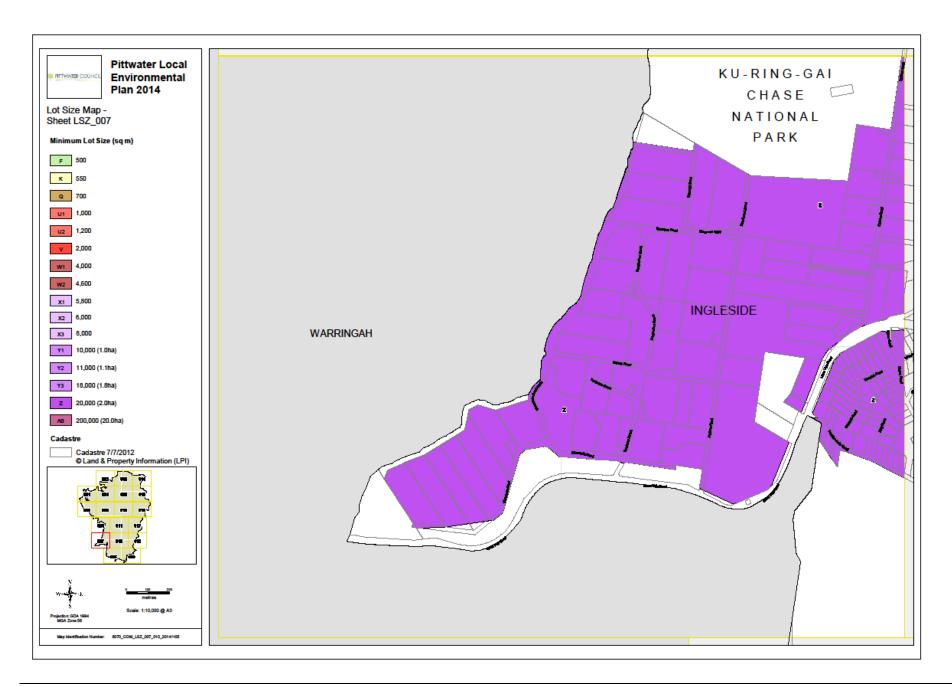


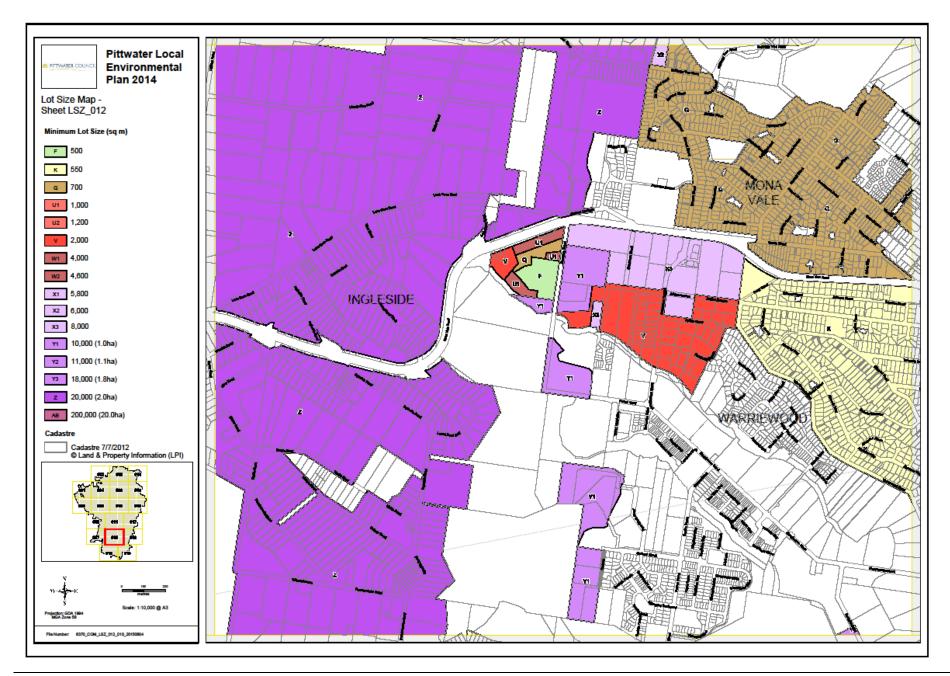


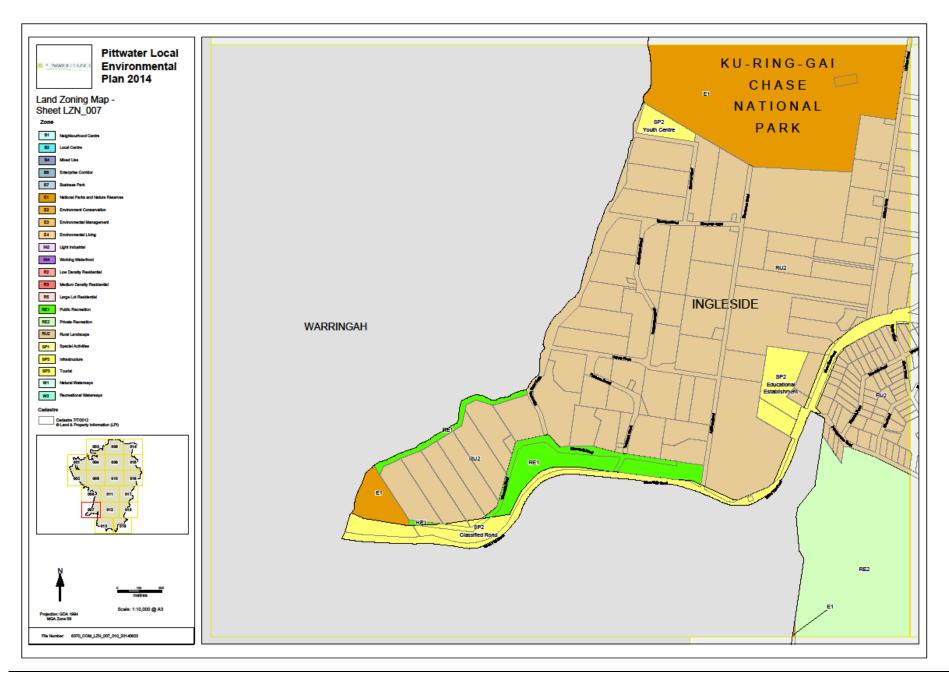


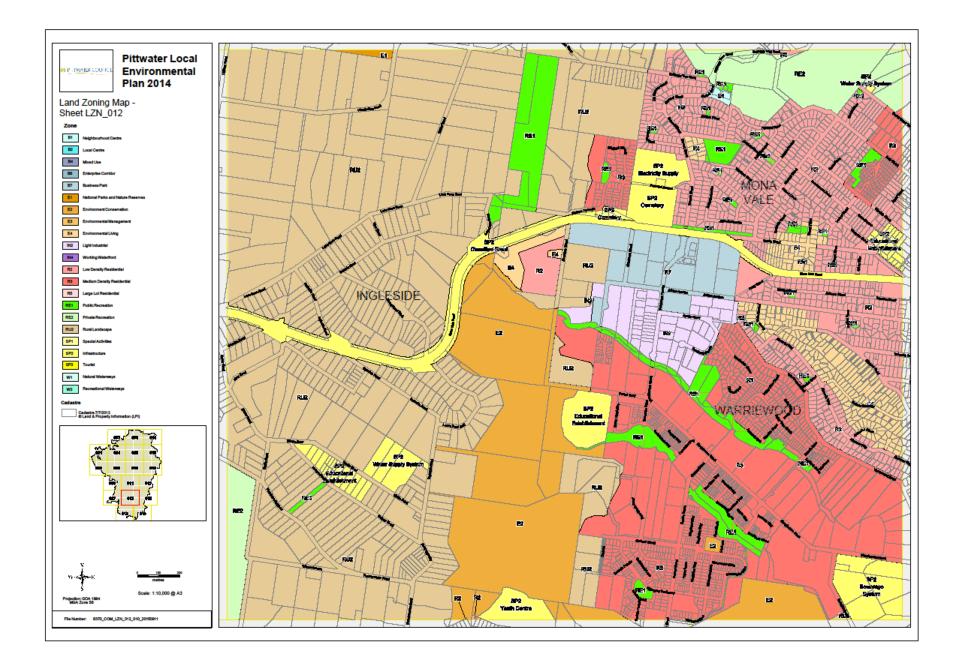




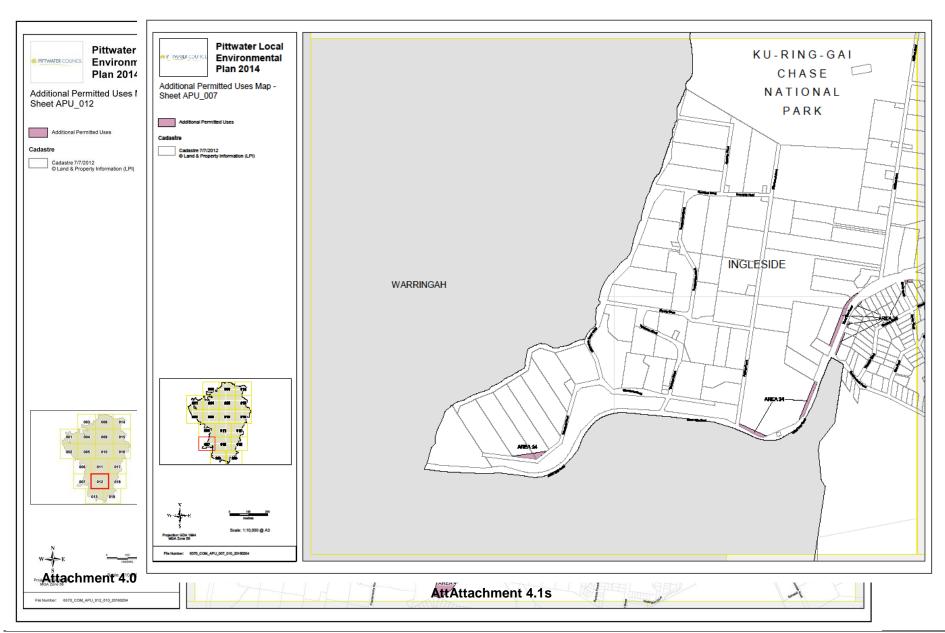


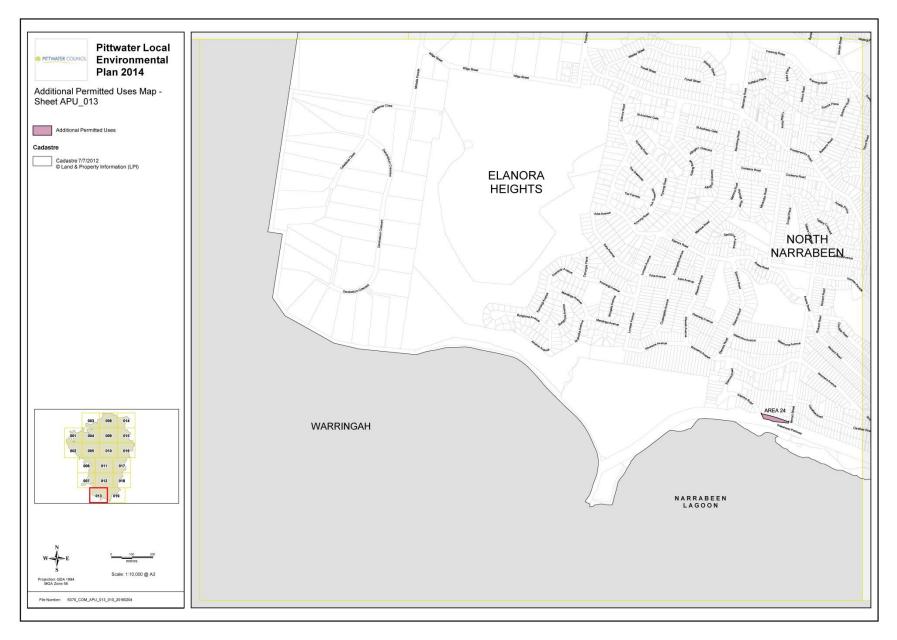


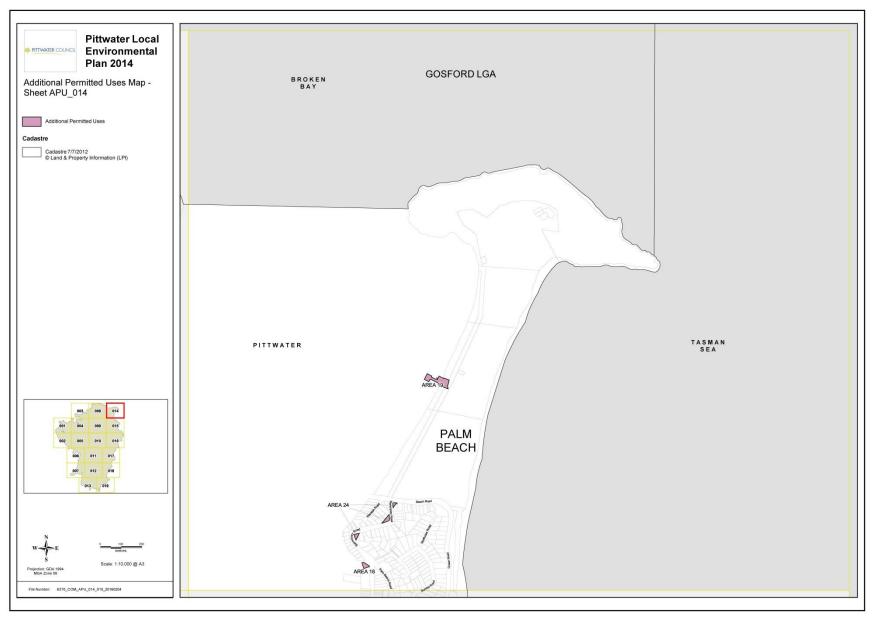


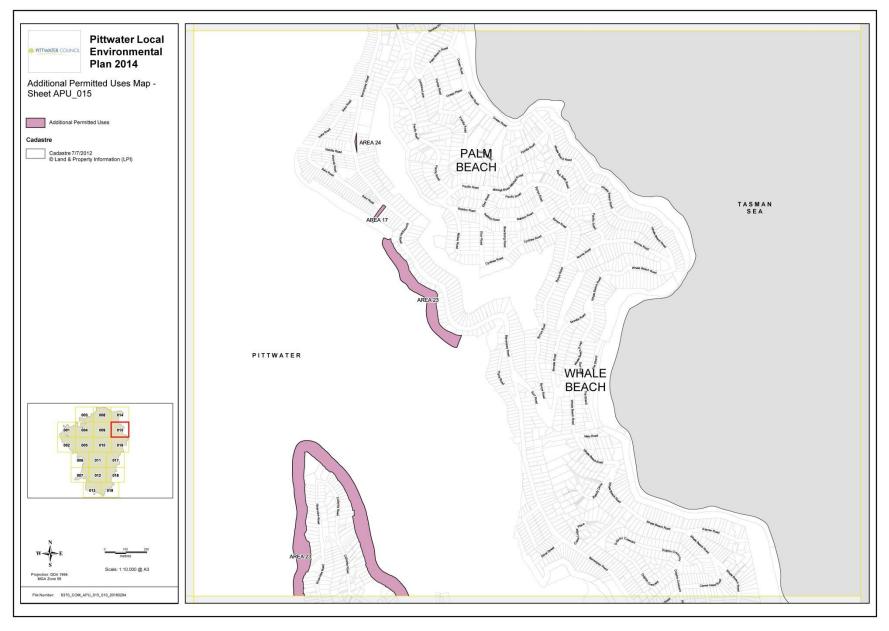


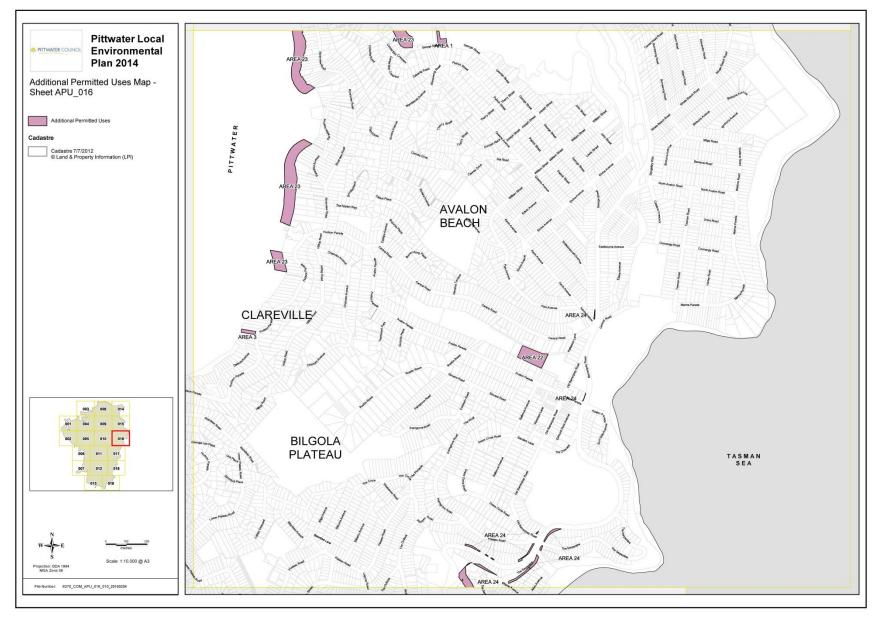
Appendix 4: Proposed Pittwater LEP 2014 Maps

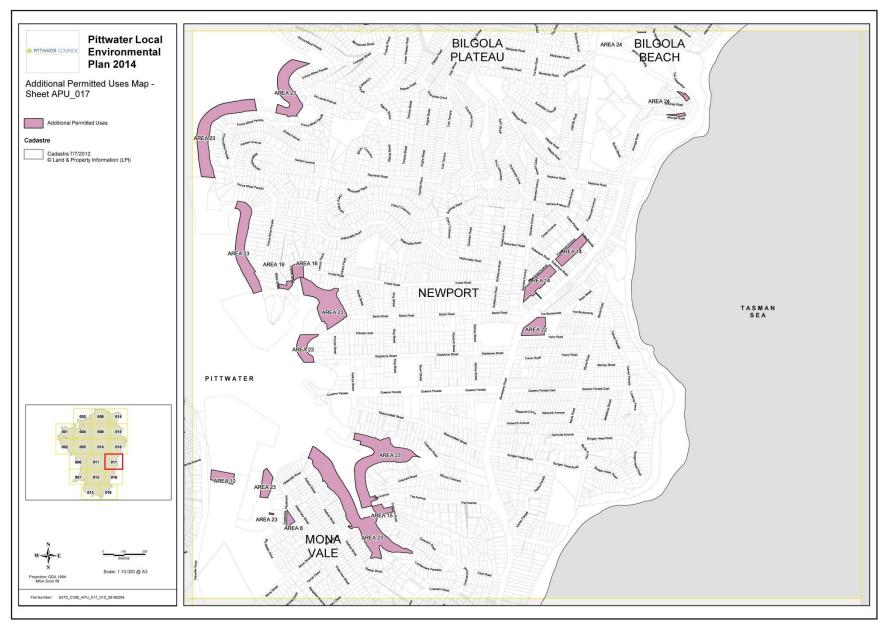





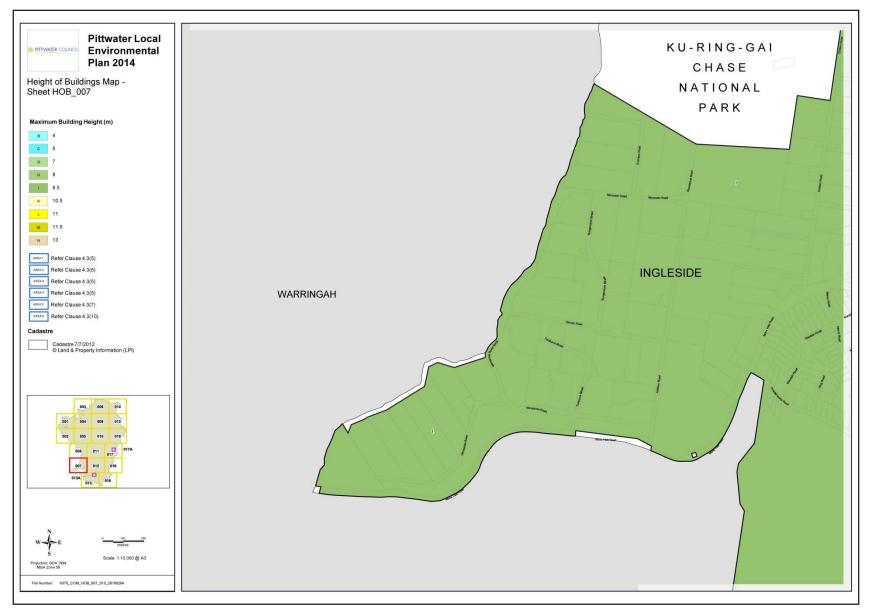


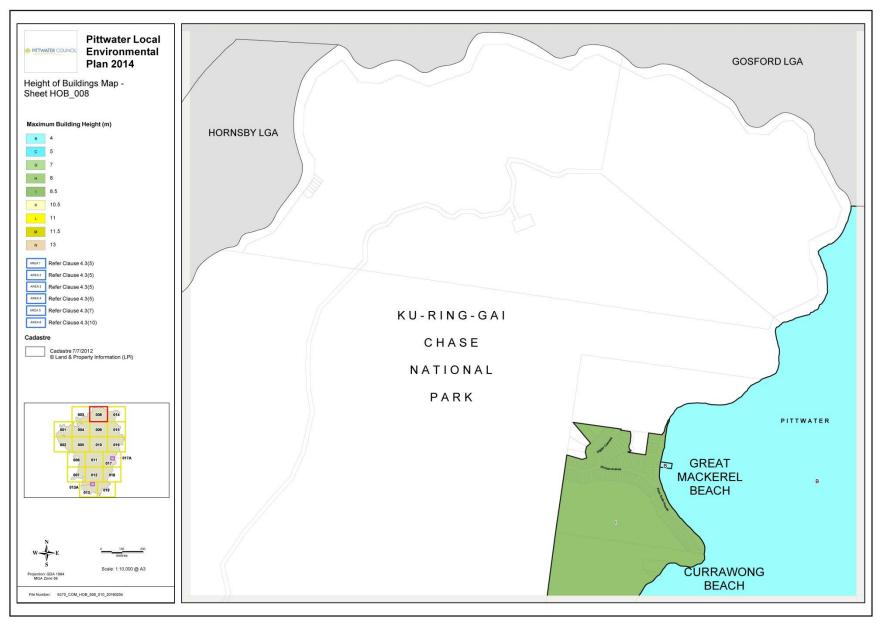


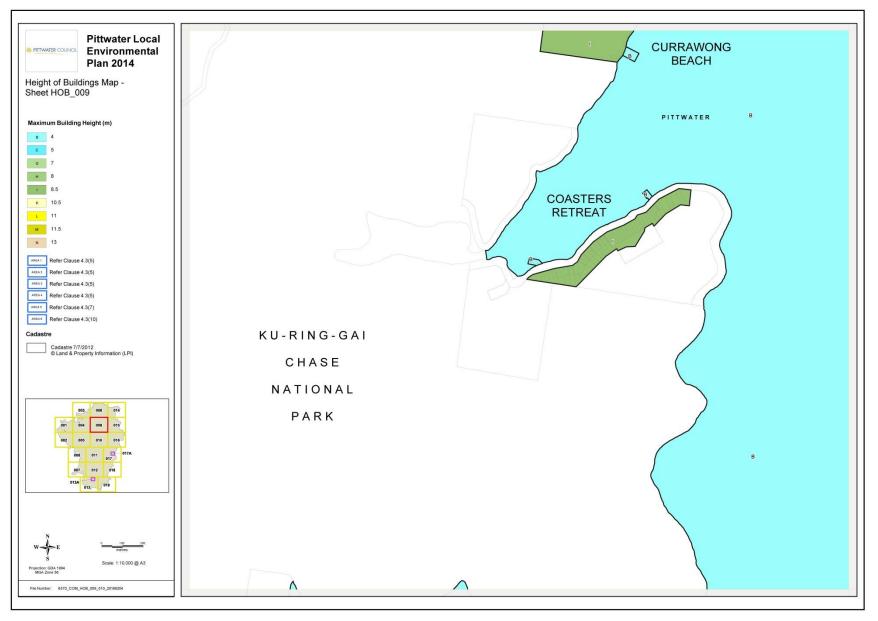


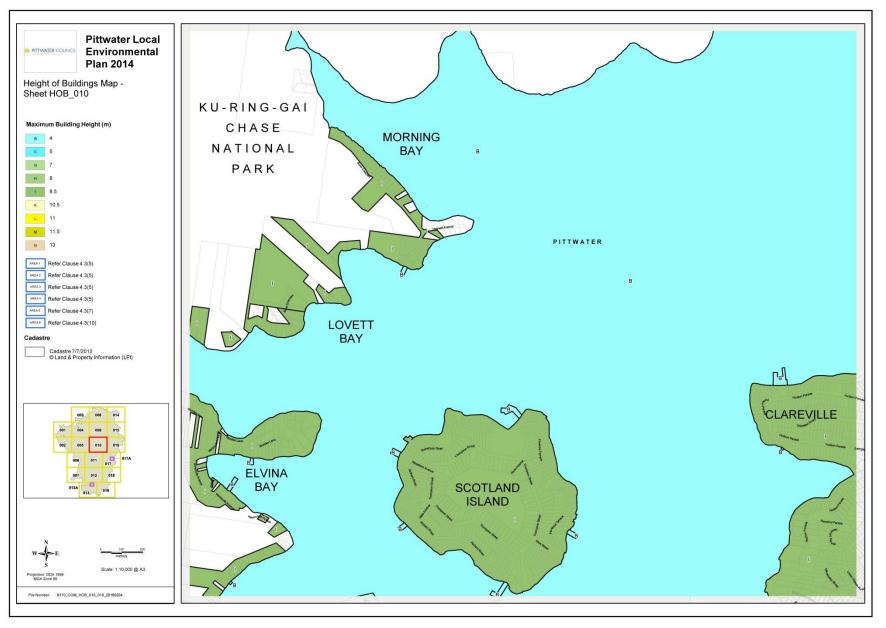


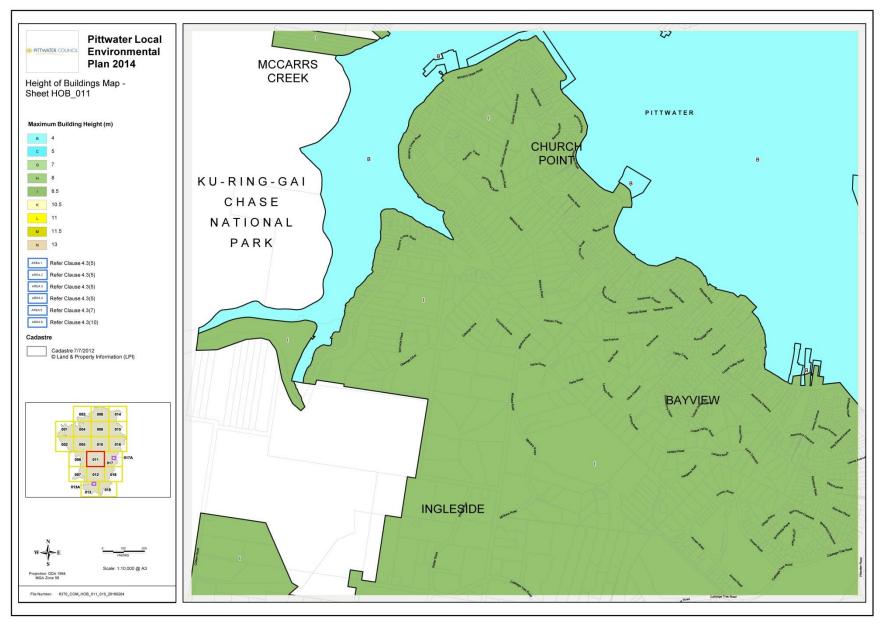


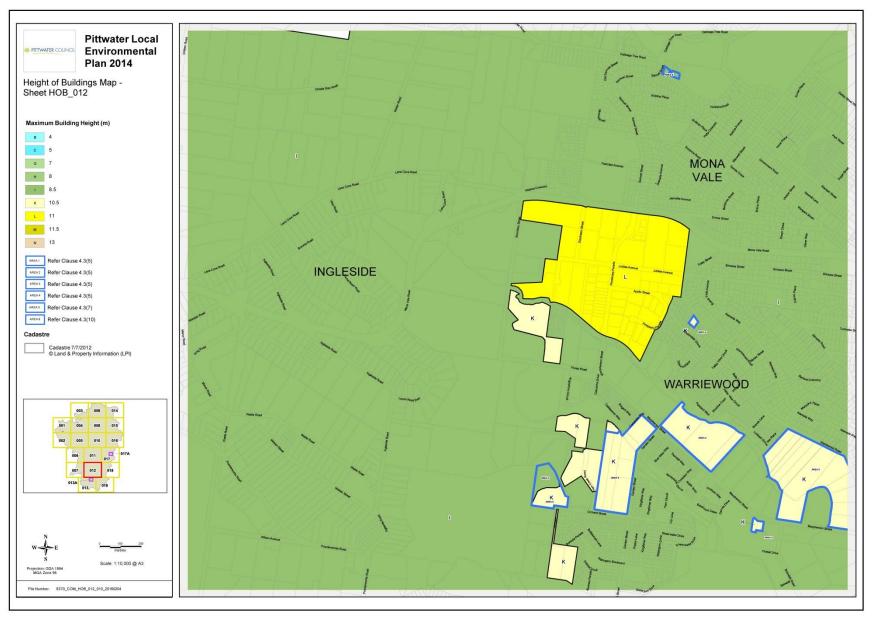


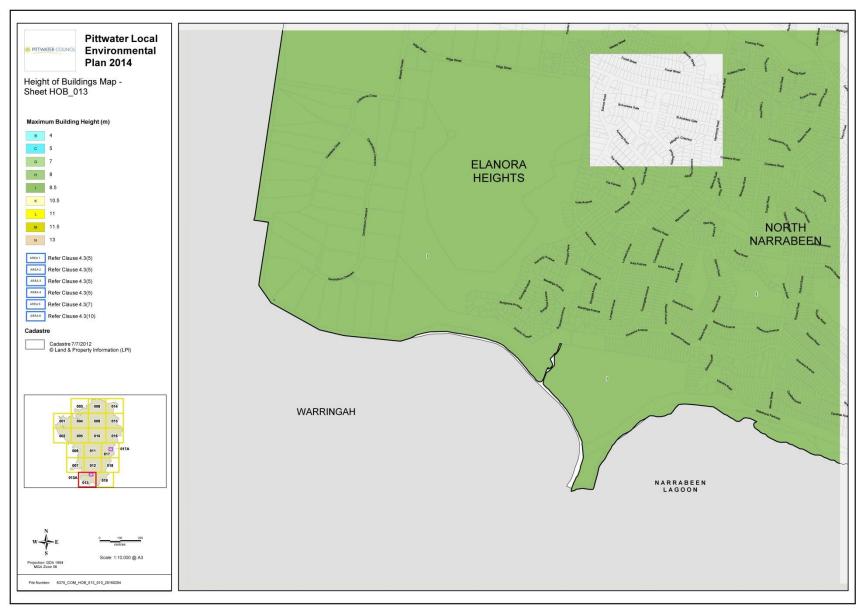


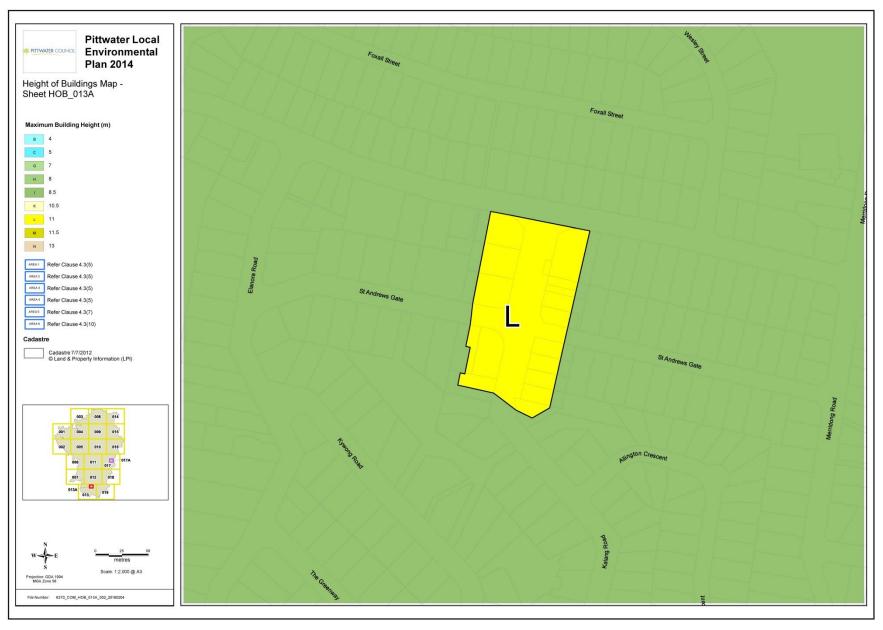


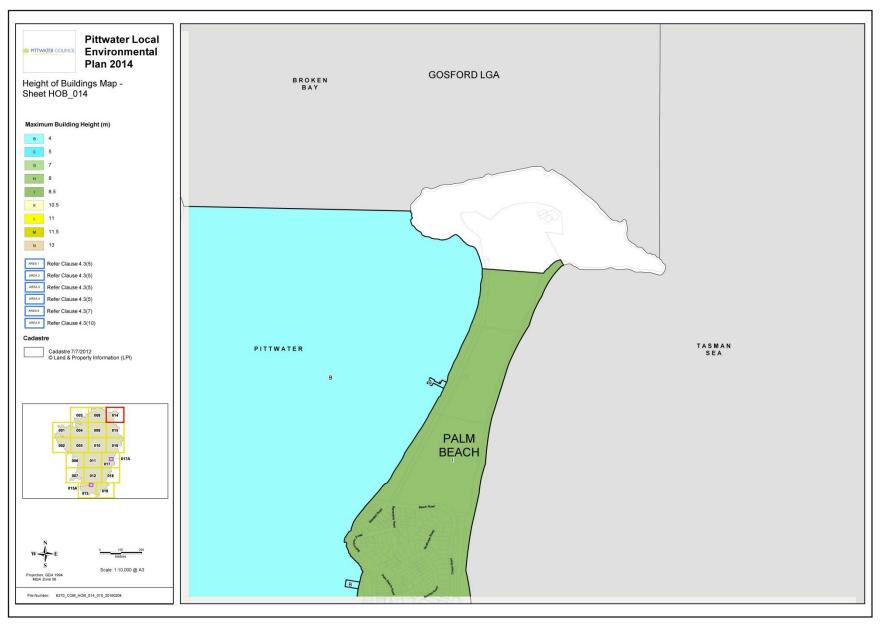


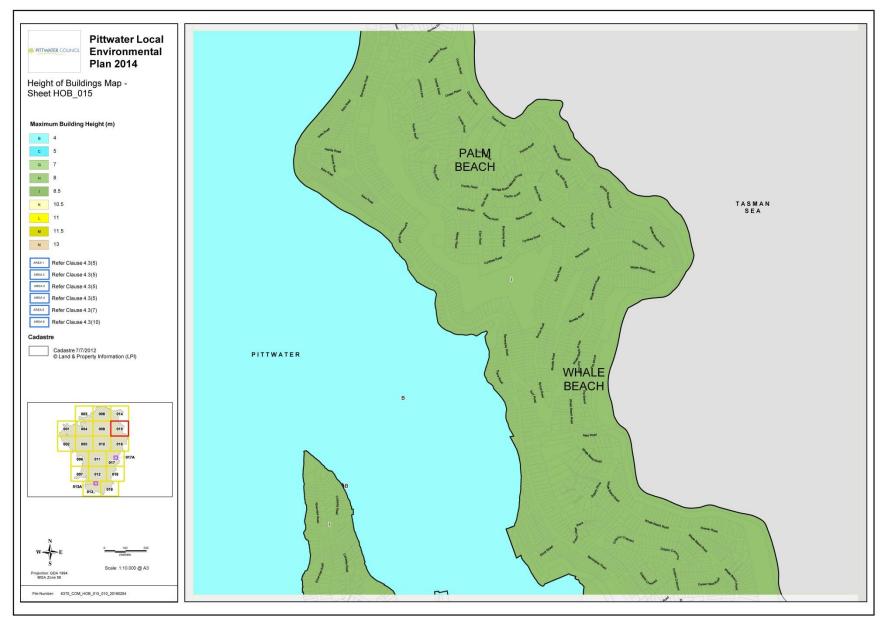


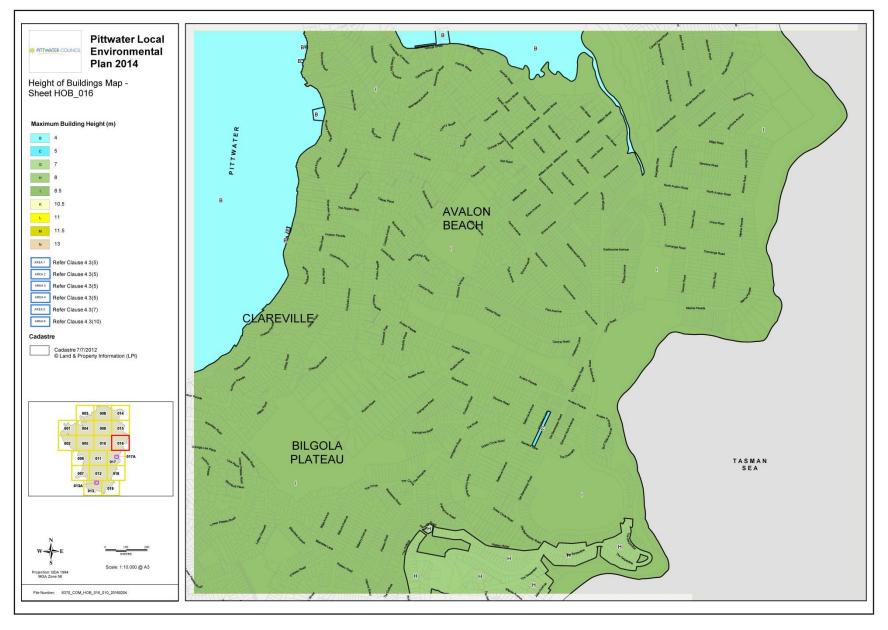


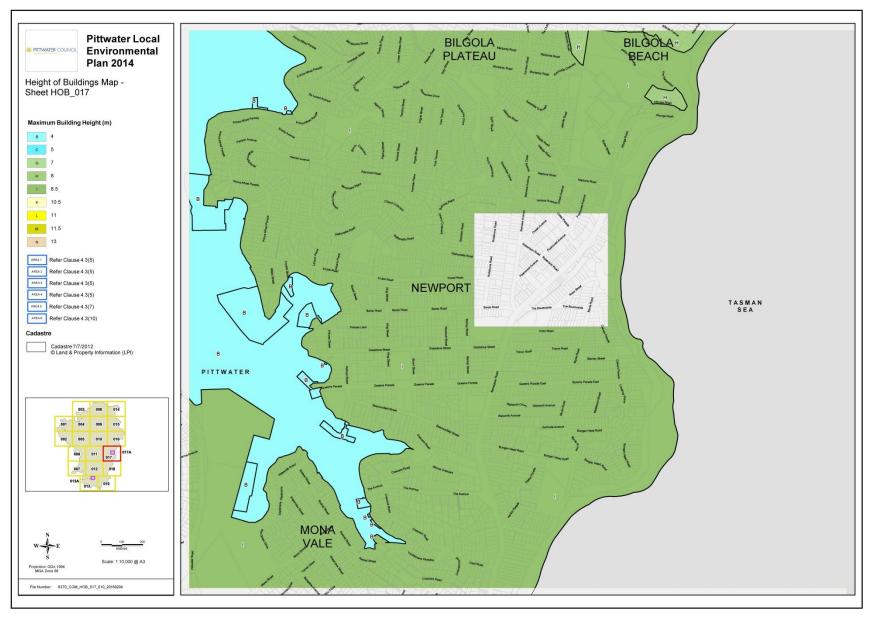


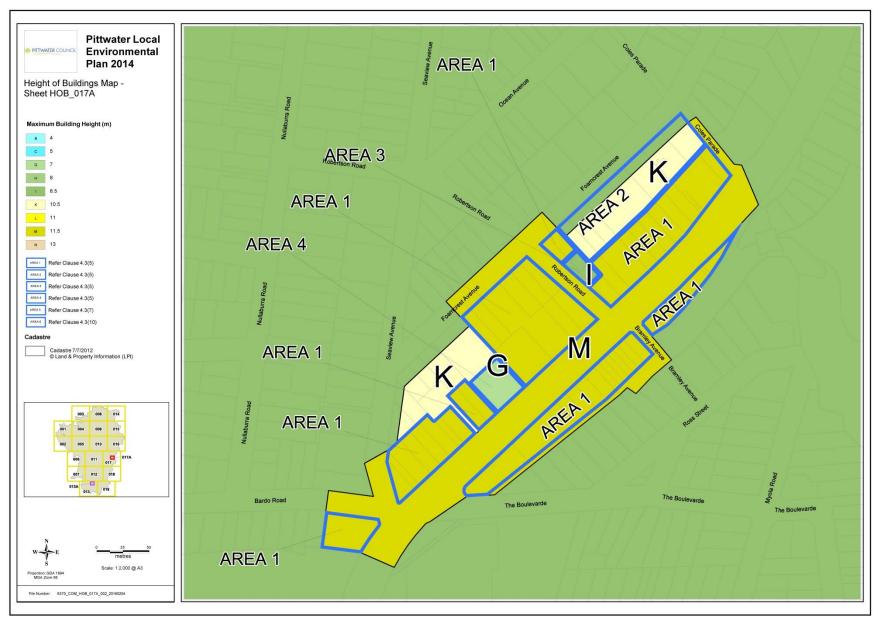


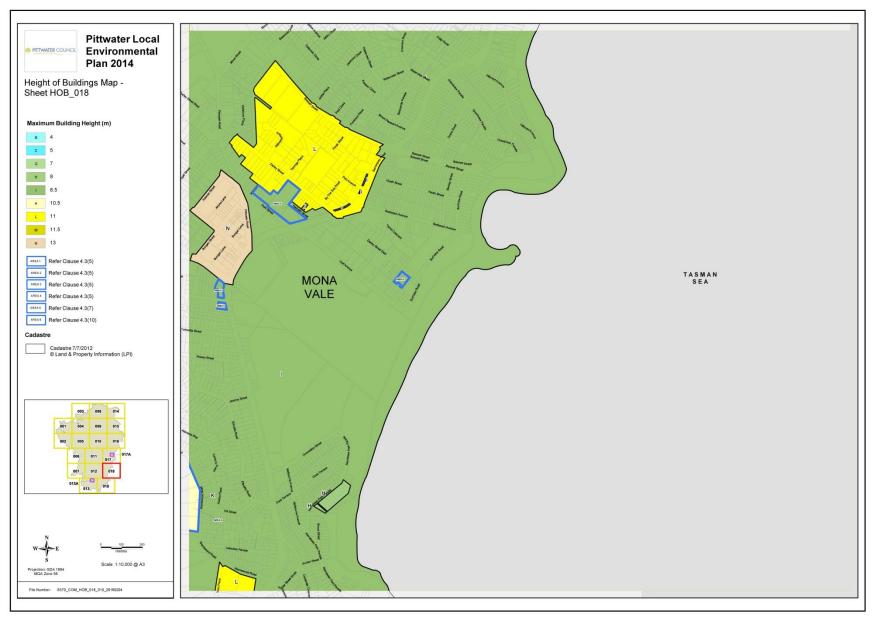


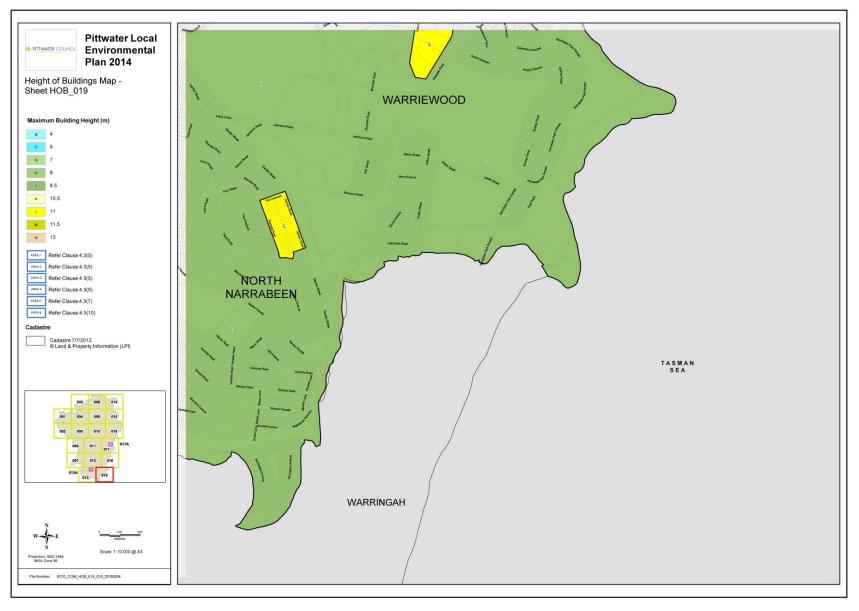


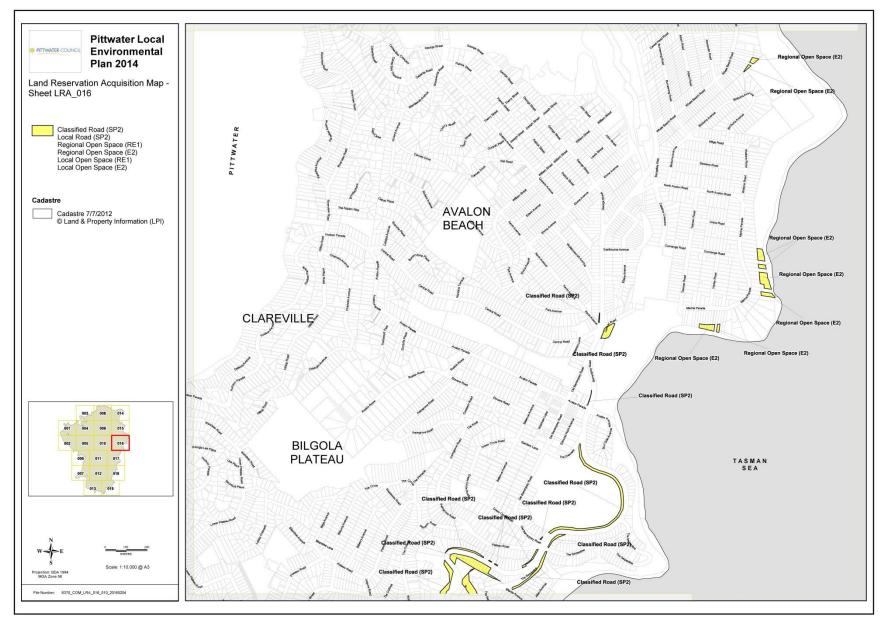


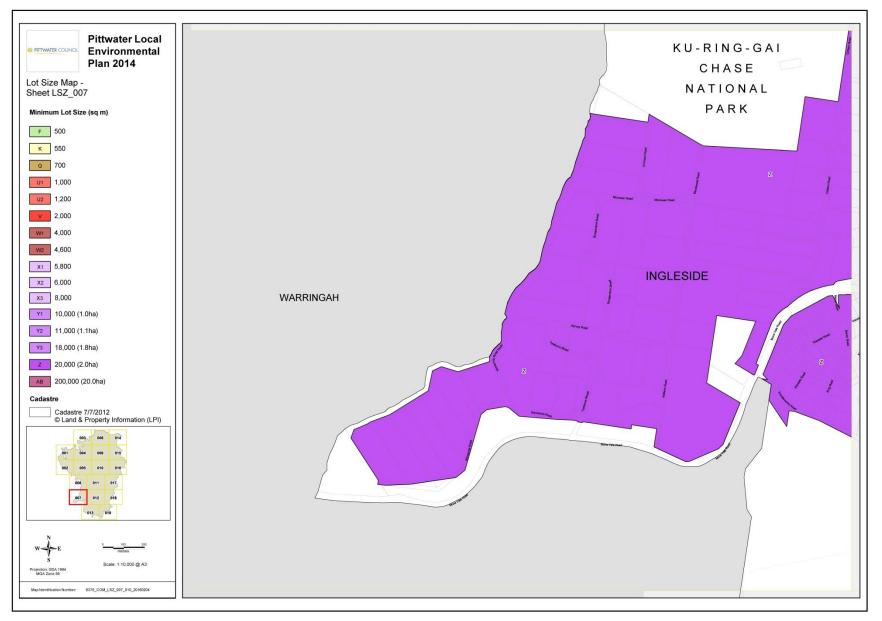


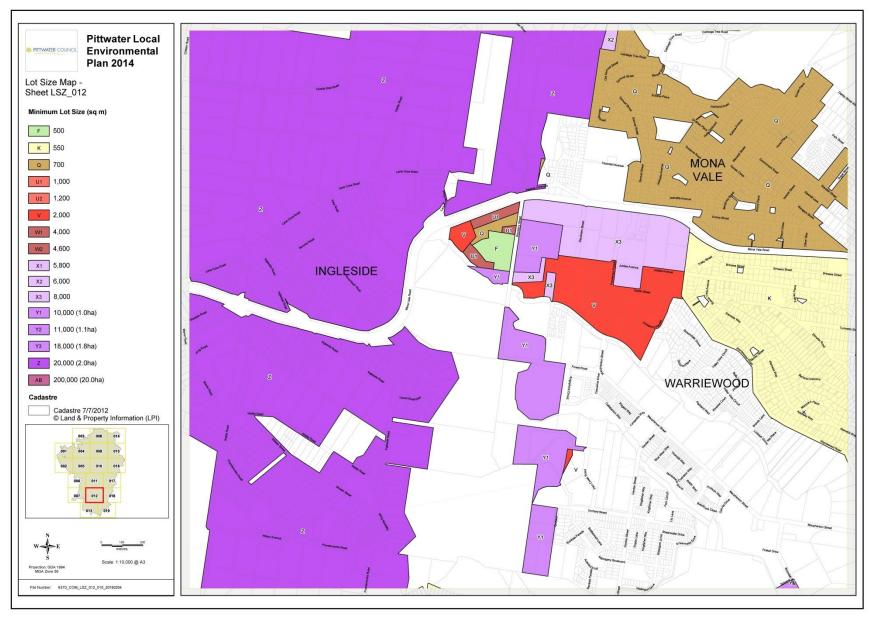


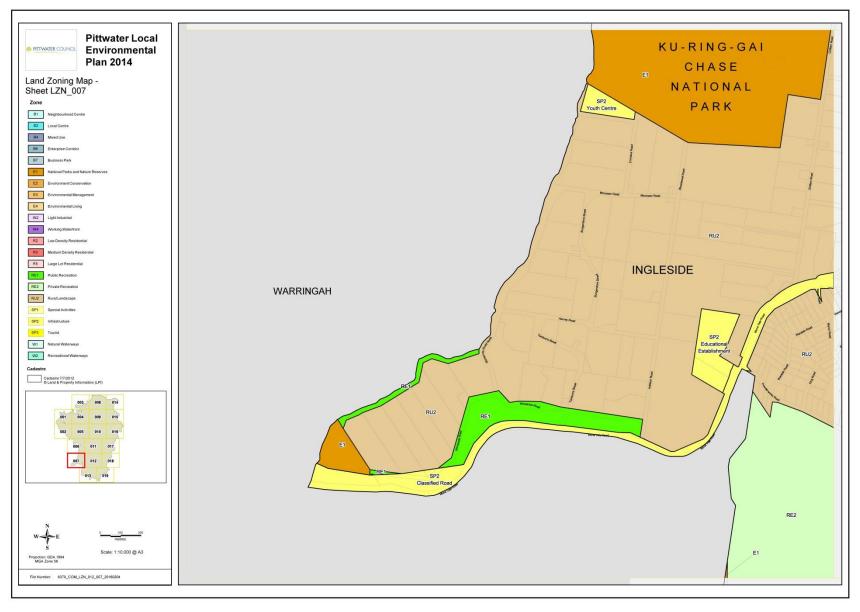


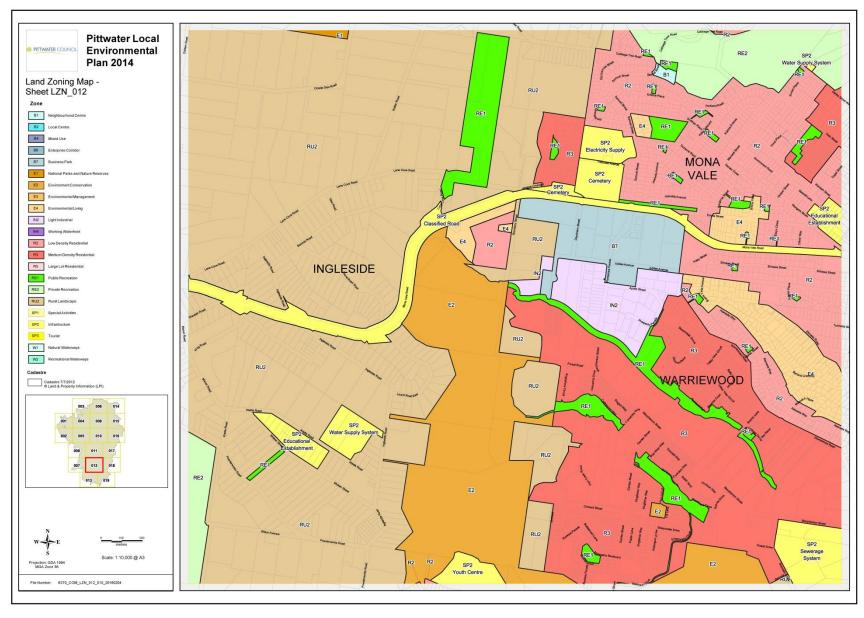












Appendix 5: Clause 28 of the Pittwater LEP 1993

28 Buildings, etc, not to be erected without consent—Zone No 9(a), 9(b), 9(c) or 9(d)

- (1) A person shall not carry out any development on land within Zone No 9 (a), 9 (b), 9 (c) or 9 (d) so as to render it unfit for the purpose for which it is reserved.
- (2) Until land within Zone No 9 (a), 9 (b), 9 (c) or 9 (d) is acquired by the public authority concerned, the council may, subject to subclause (3), consent to the carrying out of development on that land for any purpose.
- (3) (Repealed)
- (4) In considering whether to consent to an application for consent referred to in subclause (2), the council shall take into consideration:
 - (a) the effect of the proposed development on the costs of acquisition,
 - (b) the imminence of acquisition, and
 - (c) the costs associated with the reinstatement of the land for the purposes specified in item 1 of the matter relating to that zone in the Table to clause 9.
- (5) (Repealed)